

Farnham WALKING FESTIVAL



Welcome to Farnham FESTIV 2024

We look forward to welcoming you to this year's Farnham Walking Festival.

outdoors has to offer: from its villages to the beautiful

something for everyone - from short strolls around degrees covering the topics of local community, art and walks for health.

How to Book

The Small Print

Principal Summer Sponsor:



Coordinated by:



Key



Dogs allowed



Parking nearby



(maybe payable) Café/pub



Bring packed lunch



Family friendly



Wheelchair accessible



Walking boots





Easy



Moderate Strenuous



Interests



Nature





History

Ward Walks



Scan here to download the free What3words app.

With the what3words app, it's easy to find precise locations.

Download and enter the unique combination of three words to find the meeting point for your walk.



Download the **Discover** Farnham app for free on your mobile device for a variety of great self- guided walks around Farnham.

Crondall Circular



Walk Leaders: Jenny Colauhoun & Freddie the Yorkie (Farnham and District Ramblers)

Start Time: 10:15am

Approx. Finish Time: 12:45pm

Distance: 4.8 miles **Meeting Point:** All Saints

Church, Parish Office Croft Lane.

Crondall, GUI0 5OF

///ultra.foggy.dreading

Pleasant circular walk around the Crondall countryside. End location is not far from two lovely country pubs and a lovely

tea shop.



Dockenfield Delight



Walk Leader: Jane Robinson

Start Time: 2pm

Approx. Finish Time: 4:30pm

Distance: 5.5 miles

Meeting Point: The Bluebell Public House Car Park, Boundary Road, Dockenfield, Farnham,

GUI0 4FX

///spaceship.rams.hawks

Varied walk on quiet lanes and woodland paths passing lakes, rivers and streams with some beautiful old buildings to admire as well as plenty of stunning Surrey countryside.

The Big Walk for Dyslexia



Walk Leader: Hazel (Helen Arkell Dyslexia Charity) Start Time: 10:30am

Approx. Finish Time: 12:30pm

Distance: 3.1 miles

Meeting Point: Helen Arkell Dyslexia Charity, 24 West Street,

Farnham, GU9 7DR

///send.payer.treatment

This annual charity walk will explore Farnham Park with its 600-year-old landscape. The walk is suitable for families and dogs with the choice of a short or long walk. Plenty of tea and cake will be available at the Helen Arkell Dyslexia Charity once the walk is completed.

Nature Connection



Walk Leader: Helen Littlejohn (Forestry England)

Start Time: 10:30am

Approx. Finish Time: 12:00pm

Distance: 1.5 miles

Meeting Point: Alice Holt Visitor Centre, Farnham, GUIO 4LS

///youths.stands.inform

This walk is designed to be a gentle walk to reconnect you with the sights and sounds of nature. We will also learn about the history of Alice Holt too. On the way there are boards which invite us to pause, listen and touch to reconnect our senses. There are lots of native birds here too so we can listen to a bird app which will teach you about the different birds in the forest.

A Rodborough Common Walk



Walk Leaders:

Wendy F and Jennie F (Farnham & District Rambers)

Start Time: 10:30am

Approx. Finish Time: 12:30pm

Distance: 3.5 miles

Meeting Point: Rodborough Common Car Park, Portsmouth Road, Milford, GU8 5BL

///pinging.poses.positives

A circular, flat walk, with no stiles, across Bagmore Common to Elstead and return. We will include a 15-minute break for refreshments, so please bring a drink and snack especially if the weather is hot. Well behaved dogs on leads welcome. farnhamramblers.org.uk/walksprogramme.html



Ward Walk - Weybourne



Walk Leaders:

Councillor Matthew Brown and Councillor Andrew Laughton (Farnham Town Council)

Start Time: 6pm

Meeting Point: Rowhill Nature Reserve Car Park Cranmore Lane. GUII 3BD

///much.brings.editor

Join Councillors Matthew Brown and Andrew Laughton for an opportunity to chat and get to know your elected representatives. A walk around the Rowhill Nature Reserve ending up for tea at the Field Centre.

Kingsley and The Hangers







Walk Leader: Paul B (Farnham & District Rambers)

Start Time: 10am

Approx. Finish Time: 3:30pm


Distance: 10.5 miles

Meeting Point: Kingsley Pond Car Park, Forge Road, Kingsley,

GU35 9ND

///banks.ideals.rural

A walk in the hilly parts of Hampshire, taking in several of the interestingly shaped hills called "hangers", with lovely woodland and memorable countryside and views. We will include a 15-minute break for refreshments. so please bring a drink and snack and also a picnic lunch and plenty of water.



Ward Walk - Bourne







Walk Leaders:

Councillor George Murray and Councillor Michaela Martin (Farnham Town Council)

Start Time: 6pm

Approx. Finish Time: 7:30pm

Distance: 2 miles

Meeting Point: The Spotted Cow Public House, 3 Bourne Grove, Lower Bourne, Farnham **GUI0 3OT**

///invoices.draining.teacher

Join Councillors George Murray and Michaela Martin for an opportunity to chat and get to know your elected representatives. The route follows the Bourne stream from pub to pub. Duration 90 mins, all level but slightly restricted pathways. Ending at Bat & Ball pub.

Ward Walk - Hale and **Heath End**



Walk Leaders:

Councillor Sally Dickson and Councillor Tony Fairclough (Farnham Town Council)

Start Time: 6pm

Approx. Finish Time: 8pm

Distance: 2 miles

Meeting Point: Hale Village Hall Car Park, I Wings Road, Farnham, GU9 0HN

///flattens.motorist.wipe

Join Councillors Sally Dickson and Tony Fairclough for an opportunity to chat and get to know your elected representatives. St Mark's church & murals, Hale Chapel Gardens, Alma Pub (Boer War historic battle), Holy Family Chapel & Stained glass windows, End at Alma Way. Drinks at the Alfred Pub. Stops along the route.

Ward Walk -Wrecclesham and Rowledge



Walk Leaders:

Councillor John Ward and Councillor Tim Woodhouse (Farnham Town Council)

Start Time: 6pm

Meeting Point: St James' Church, Rowledge, Farnham, GUI0 4EN

///briefing.wings.crunching

Join Councillors John Ward

and Tim Woodhouse for an opportunity to chat and get to know your elected representatives. A Walk around Alice Holt Forestry Commission.

Ward Walk - Badshot Lea and Moor Park



Walk Leaders:

Councillor Chris Jackman and Councillor Mark Merryweather (Farnham Town Council)

Start Time: 6pm

Approx. Finish Time: 8:30pm

Distance: 3.4 miles

Meeting Point: Shepherd & Flock Public House, 22 Moor Park Lane, Farnham, GU9 9IB

///stump.rust.client

Join Councillors Chris Jackman and Mark Merryweather for an opportunity to chat and get to know your ward representatives. The walk commences from the Shepherd and Flock Pub, along Moor Park Way and Moor Park House Way, to Mother Ludlam's Cave. The spring at the cave was a water source for monks at Waverley Abbey, the first Cistercian Abbey in England, founded c. I 128. The story of Mother Ludlam, a white witch, is that she resided in the cave, lending out pots and pans to the locals. She did this for several years until someone failed to return one as promised. Mother Ludlam packed up and left, never to be seen again! A large copper cauldron was said to be taken to Waverley Abbey where it remained until Henry VIII dissolved the monastery and it was moved to St Mary's Church in Frensham.

Exploring the North Downs Way - Farnham to Guildford



Walk Leader: Chris Howard (Surrey Hills Society)

Start Time: 10am


Approx. Finish Time: 4pm


Distance: 14 miles

Meeting Point: Entrance to Farnham Station, GU9 8AD

///rungs.airless.whirlpool

Join Christine Howard DL (President) and Ken Bare (Vice President) of the Surrey Hills Society on this long-distance walk along the North Downs Way from Farnham to Guildford. Enjoy several stops along the way to enjoy the views. Bring a picnic lunch. We will also stop at Watts Gallery Cafe for afternoon break and refreshments before our final arrival at Guildford Railway station. From here you can take a train back to Farnham.





History Walking Tour of Farnham*



Walk Leader: Finn Doherty Start Time: 10:30am **Approx. Finish Time:** 12:30pm

Distance: 2 miles **Meeting Point:** Gostrey Meadow Band Stand, Union Road, Farnham, GU9 7RH ///obligated.hobbies.hood

*Pre-booking is required. Come join Finn for a fascinating journey through the historical streets of Farnham! Discover hidden gems, hear tales of famous figures, and immerse yourself in the rich history of this charming location. Finn is raising funds for his school charity trip to Peru in the summer of 2025, suggested donation of £5 per person per tour. Search 'History tour of Farnham' on Eventbrite to book your place.

Mindfulness in Nature Walk



Walk Leader: Philippa Bassett Start Time: 1.45pm

Approx. Finish Time: 3.15pm

Distance: 2-3 miles **Meeting Point:** Alice Holt Visitor Centre, Farnham,

GUIO 4IS

///youths.stands.inform

A slow, sensory based walk taking time to pause, reflect and notice our surroundings at Alice Holt Forest. Incorporating a mindfulness technique the aim is to slow down, de-stress from the day-to-day challenges and leave refreshed and more calm. £12 for adults, £5 for children and free for children under 5.

Trees of Farnham **Town Centre**



Walk Leader: David Hepper Start Time: 2:30pm

Approx. Finish Time: 4pm

Distance: < 2 miles Meeting Point: The water fountain in Gostrey Meadow, Union Road, Farnham, GU9 7RH

///earth.expectant.louder

A gentle and slow walk around the streets of Farnham to see the variety of street and park trees. (Based on Peter Bridgeman's 2016 leaflet, published by Farnham Town Council).

WWF Great Wild Walk*



Walk Leader: WWF-UK Start Time: 10am

Approx. Finish Time: 3pm Distance: 5 or 10 miles **Meeting Point:** Alice Holt (by the bike hire shop), Farnham, GU10 41 S

///compound.boost.evolution

*Pre-booking is required. The forests you walk, talk, and relax in are under threat from climate change. Will you take action? Unite with WWF at a brand-new event in Alice Holt Forest, Walk 5 or 10 miles and raise funds to save the places you love. Please register your place: https://www.wwf.org.uk/events/ great-wild-walks/alice-holt

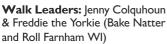


Froyle Circular









Start Time: 10:15am

Approx. Finish Time: 12:45pm

Distance: 5 miles

Meeting Point: Lower Froyle Village Hall Car Park. It is a very busy hall, so it might be advisable to park in the road.

GU34 4LG SU760 441

///dictation.ranch.drama

Circular walk starting in Lower Froyle, goes through open fields, country lanes. Dogs on leads welcome. There is a steep hill so be prepared. Also be prepared for mud and wet ground. There is some road walking.



History Walking Tour of Farnham*



Walk Leader: Finn Doherty Start Time: 10:30am

Approx. Finish Time: 12:30pm

Distance: 2 miles

Meeting Point: Gostrey

Meados Band Stand, Union Road,

Farnham, GU9 7RH

///obligated.hobbies.hood

*Pre-booking is required. Come join Finn for a fascinating journey through the historical streets of Farnham! Discover hidden gems, hear tales of famous figures, and immerse yourself in the rich history of this charming location. Finn is raising funds for his school charity trip to Peru in the summer of 2025, suggested donation of £5 per person per tour. Search 'History tour of Farnham' on Eventbrite to book your place.

History & Management of Farnham Park





Walk Leader: Nick Macfarlane (Waverley Borough Council)

Start Time: Ipm

Approx. Finish Time: 4pm

Distance: 3 - 4 miles

Meeting Point: Farnham Park Car Park, Folly Hill, GU9 0AU ///clasping.cuddling.processor

A guided walk of the history of Farnham Park and its historical landscape. The walk will include all the major site features, as well as the less known ones too. From the stone age to the Second World War, you'll get your hands on genuine artifacts found in the park as well as historic photographs. You will also get a first-hand glimpse of current management as outlined in the heritage landscape restoration.



Wednesday 22 May

Farnham in Bloom **Judging Route Walk**









Walk Leaders: lain McCready and Stacey Wills (Farnham Town Council)

Start Time: 4pm

Approx. Finish Time: 6pm

Distance: < 2 miles

Meeting Point: Farnham Town Hall, South Street, Farnham, GU9 7RN ///wonderful.madder.fades

This walk is the route that Farnham in Bloom will be taking the RHS Britain in Bloom and South and South East in Bloom judges this summer. This route through the town centre showcases the best floral displays and interesting areas to impress the judges. The leaders will explain what the judges look out for, the work of different community groups and volunteers and explain what work has been undertaken to wow them!



Farnham Walking Festival Calendar



Crondall Circular

10:15am, 4.8 miles All Saints Church, Crondall

Dockenfield Delight

2pm, 5.5 miles
The Bluebell Public House Car Park,
Dockenfield



The Big Walk for Dyslexia

10:30am, 3.1 miles Helen Arkell Dyslexia Charity



Nature Connection

10:30am, 1.5 miles Alice Holt Visitor Centre



A Rodborough Common Walk

10:30am, 3.5 miles Rodborough Common Car Park

Ward Walk - Weybourne

6pm

Rowhill Nature Reserve Car Park



Kingsley and The Hangers

10am, 10.5 miles Kingsley Pond Car Park

Ward Walk - Hale and Heath End

6pm

Hale Village Hall Car Park

Ward Walk - Wrecclesham and Rowledge

10:15am, 4.8 miles St James' Church, Rowledge

Ward Walk - Bourne

6pm, 2 miles

The Spotted Cow Public House



Ward Walk - Badshot Lea and Moor Park

6pm, 3.4 miles Shephard & Flock Public House



Exploring North Downs Way

10am, 14 miles

Entrance to Farnham Train Station

History Walking Tour of Farnham*

Pre-booking Required

10:30am, 2 miles

Gostrey Meadow Band Stand

Mindfulness in Nature Walk

1:45pm, 2-3 miles

Alice Holt Visitor Centre

Trees of Farnham Town Centre

2:30pm, < 2 miles

Gostrey Meadow, Union Road Gates



WWF Great Wild Walk*

Pre-booking Required

9:30am, 5 or 10 miles

Alice Holt Forest

Froyle Circular

10:15am, 5 miles

Lower Froyle Village Hall Car Park

History Walking Tour of Farnham*

Pre-booking Required

10:30am, 2 miles

Gostrey Meadow Band Stand



History and Management of Farnham Park

Ipm, 3-4 miles

Farnham Park Car Park, Folly Hill



Farnham in Bloom Walk

4pm. < 2 miles Farnham Town Council Offices



Tice's Meadow - Biodiversity Trail

10am, 1.5 miles Tice's Meadow Main Entrance



10am, 11 miles East Meon Village Hall Car Park



Aldershot History Walk

10am, 4 miles Wellington Statue Car Park

Walk for the Ukrainian Community

12:30pm, 3 miles Victoria Garden, by statue



Bentley Circular

10:15am, 5 miles Bentley Village Church

Caesar's Camp

10:30am, 3.5 miles Rowhill Nature Reserve Car Park



A Chawton and Selborne Walk

10am, 10 miles Chawton Village Car Park, GU34 ISD

Gentle Walk Through Rowhill Copse

I Iam. < 2 miles

Field Centre, Rowhill Nature Reserve

Ward Walk - North West Farnham

2:30pm

UCA, Farnham



Ward Walk - Castle

10:30am

Gostrey Meadow Bandstand



Town Centre Parks and Plaques

2pm, 2 miles

Borelli Walk, South Street, by River Wey



West Meon and the Surrounds

10am, 10 miles

West Meon Village Hall Car Park



Ward Walk - Shortheath and Firgrove

10:30am

Load Bakery, 41 Ridgeway Road

Farnham Park Bat and Ghost Walk

7:30pm, 2 - 3 miles

Farnham Park Car Park



Uncover the Secrets of Alice Holt **Forest**

10am, 2.5 miles

Alice Holt Visitor Centre

Guided Tour of Farnham

(£5 per head)

10am, 1-1.5 miles

Wagon Yard Car Park

Upper, Middle and Lower Old Park

10:15am, 4.5 miles

Upper Hart Car Park

Gentle Walk Through Rowhill Copse

+ Tea

1:30pm, < 2 miles

Field Centre, Rowhill Nature Reserve

Tice's Meadow Nature Reserve Biodiversity Trail



Walk Leader: Mark Elsoffer (Tice's Meadow Bird Group)

Start Time: 10am

Approx. Finish Time: Ipm

Distance: 1.5 miles

Meeting Point: Main entrance. Tice's Meadow, Badshot Lea

Road, GUII 3RI

///shape.adjust.chew

There are no facilities on site and little shelter. Please dress appropriately for the weather. Walking boots or wellies recommended. On-street parking only on Badshot Lea Road - please consider car-sharing if possible.

East Meon to the South **Downs Way**











Walk Leader: Sue F (Farnham & District Ramblers)

Start Time: 10am

Approx. Finish Time: 3pm

Distance: | | miles

Meeting Point: East Meon Village Hall Car Park,

Workhouse Lane, GU32 IPF ///scrapping.ponies.openly


We start the walk going up Park Hill, then on to The South Downs Way through woodland and farmland until we reach the bracing Chalk Downs uplands with fantastic views. Steep ascents (approximately 1060ft in total) and possibly slippery and muddy if wet.

Friday 24 May

Aldershot History Walk







Start Time: 10am

Approx. Finish Time: Ipm

Distance: 4 miles

Meeting Point: Wellington

Statue Car Park, Claycart Rd, Aldershot GUII IOB

///analogy.lies.school

A walk around the centre of Aldershot to explore its 19th century history.

Friday 24 May

Walk for the members of the Ukrainian **Community**



Walk Leaders: Anastasija Start Time: 12:30pm Approx. Finish Time: 3pm

Distance: 3 miles

Meeting Point: Victoria Garden

- by statue, GU9 7RN

///apparatus.steroids.binds

Meet at Victoria Garden by the statue for a walk around Farnham to showcase some of Anastasiia's favourite hidden green spaces within Farnham. The walk will end at Farnham Castle.



Bentley Circular







Walk Leaders: |enny

Colguhoun & Freddie the Yorkie (Farnham and District Ramblers)

Start Time: 10:15am

Approx. Finish Time: 12:45 pm

Distance: 5 miles

Meeting Point: St Mary's Church, Church Ln, Bentley, GUI0 5NA - please Park at the end of the Car Park SU785 447 ///cloud.samplers.submits

Pleasant circular walk starting from Bentley Church, walking through some beautiful countryside. Be aware there are at least 11 stiles. There are some inclines, and the area is bound to be muddy. Dogs on leads most welcome. There is some road walking.

Caesar's Camp









Walk Leaders: Ollie, Emma and Toby (the Sprocker Spaniel) Cluskey

Start Time: 10:30am Approx. Finish Time: 12pm

Distance: 3.5 miles

Meeting Point: Rowhill Nature Reserve Car Park, Cranmore Ln,

GUII 3BD

///when.stem.broom

A walk around the Heathland East Side of Caesar's Camp, taking in views as far away as London from Jubilee Clump which was also the site for filming of the recent House of Dragon series.

A Chawton and Selborne Walk









Walk Leader: Julia Hilton (Farnham & District Ramblers)

Start Time: 10am

Approx. Finish Time: 3pm

Distance: 10 miles

Meeting Point: Chawton Village Car Park, Winchester

Road, Alton, GU34 ISD

///mats.hydration.riders

Enjoy the glorious Hampshire countryside from Chawton to Selborne, including woodland and open farmland. We will include a 15-minute break for refreshments, so please bring a drink and snack and also a picnic lunch and plenty of water.

Gentle Walk Through **Rowhill Copse**



Walk Leader: Jackie De La Haye (Rushmoor Borough Council)

Start Time: Ham

Approx. Finish Time: Ipm

Distance: < 2 miles

Meeting Point: Rowhill Nature


Reserve Field Centre (visible from Car Park), Cranmore Ln,

GUII 3BD

///much.brings.editor

Start at the Field Centre and walk up onto Hallimore Hill then descend down to the Spine Path in the Reserve which meanders past the source of the River

Blackwater down to Sweet Chestnut Glade. Then towards the field, which is similar to a meadow. After that we will take the path following the stream using the boardwalk to make our way back to the Field Centre.



Ward Walk - North West Farnham







Walk Leaders: Councillor Graham White and Councillor David Beaman

(Farnham Town Council)

Start Time: 2:30pm

Meeting Point: University for the Creative Arts, Falkner Road, Farnham, GU9 7DS

///appointed.cups.motorist

Join Councillors Graham White and David Beaman for an opportunity to chat and get to know your ward representatives. Walk begins at the University for the Creative Arts entrance. leading you through Farnham Park up to Hale Community Centre.

Ward Walk - Castle







Walk Leaders: Councillor Alan Earwaker and Councillor George Hesse (Farnham Town Council)

Start Time: 10:30am **Meeting Point:** Gostrey

Meadow, Union Road, Farnham, GU9 7RH

///obligated.hobbies.hood

Join Councillors Alan Earwaker and George Hesse for an opportunity to chat and get to know your elected representatives.

Town Centre Parks and Plaques



Walk Leader: Peter Bridgeman

Start Time: 2pm

Approx. Finish Time: 4pm

Distance: 2 miles

Meeting Point: Borelli Walk (by the River Wey), South Street, **GU9 700**

///bedroom.according.blurts

A walk around Farnham town centre visiting 10 parks and gardens discussing their history, trees and main attractions and en route. observing some 60 plus plaques commemorating important Farnham people, places and events over the past millennium.



West Meon and the Surrounds



Walk Leader: Derek K (Farnham & District Ramblers)

Start Time: 10am

Approx. Finish Time: 3:30pm

Distance: 10 miles

Meeting Point: West Meon Village Hall Car Park, Headon

View, GU32 ILH

///success.thrusters.revamped

After leaving West Meon we make our way to Old Winchester Hill, Exton village and Beacon Hill. The walk is hilly, but we will be rewarded with good views. We will include a 15 minute break for refreshments, so please bring a drink and snack and also a picnic lunch and plenty of water. As a visitor, if you wish to join this walk do make sure you are fit enough for the pace and terrain.

Ward Walk -**Shortheath and Firgrove**









Walk Leaders: Councillor Brodie Mauluka and Councillor Kika Mirylees (Farnham Town Council)

Start Time: 10:30am

Meeting Point: Loaf Bakery, 41 Ridgeway Road, Farnham,

GU9 8NN

///zapped.terminal.heartened

Join Councillors Brodie Mauluka and Kika Mirylees for an opportunity to chat and get to know your elected representatives.

Farnham Park Bat and Ghost walk



Walk Leader: Nick Macfarlane (Waverley Borough Council)

Start Time: 7:30pm

Approx. Finish Time: 9:30pm

Distance: 2 - 3 miles

Meeting Point: Farnham Park Car Park, Folly Hill, GU9 0AU

///clasping.cuddling.processor

An evening walk around Farnham Park looking for bats in a range of habitats. Learn about the native bat species and how to use a bat detector.





A Circular Walk Through Upper, Middle and Lower Old Park



Walk Leaders: Jenny Colquhoun & Freddie the Yorkie (Bake Natter and Roll Farnham WI)

Start Time: 10:15am

Approx. Finish Time: 12:45pm

Distance: 4.5 miles

Meeting Point: Upper Hart

Car Park, GU9 7HD

(Car Park Free on Sunday)

///harder.burden.ballparks

Pleasant circular walk starting from the centre of Farnham at the Upper Hart Car Park, walking through some beautiful countryside. There are some inclines, and the area is bound to be muddy. Dogs on leads most welcome. There is some road walking.

Gentle Walk Through **Rowhill Copse**



Walk Leader: lackie De La Haye

Start Time: 1:30pm

Approx. Finish Time: 2:30pm

Distance: < 2 miles

Meeting Point: Rowhill Nature Reserve Field Centre (visible

from Car Park), Cranmore Ln, GUII 3BD

///much.brings.editor

Start at the Field Centre and walk up onto Hallimore Hill then descend down to the Spine Path in the Reserve which meanders past the source of the River Blackwater down to Sweet Chestnut Glade. Then towards the field, which is similar to a meadow. After that we will take the path following the stream using the boardwalk to make our way back to the Field Centre. Should participants feel the hill is too steep we will head straight for the Spine Path which runs mainly through the centre of the Reserve and take a detour before we reach the Sweet Chestnuts. Optional cream tea at end of the walk for £5.





Uncover the Secrets of Alice Holt







Walk Leader: Alex Vernon (Forestry England)

Start Time: 10am

Approx. Finish Time: 12pm

Distance: 2.5 miles

Meeting Point: Alice Holt

Visitor Centre, Farnham, GUI04LS

///vouths.stands.inform

Join our experienced rangers for a 90-minute walk through the ancient forest of Alice Holt. Learn about the varied wildlife and ecology of the site, as well as its rich history spanning Roman settlements, Norman enclosure, medieval hunts, and 18th century shipbuilding. There are limited benches along the route, and the track is uneven in places.



Farnham Town Walks: Ioin a Guided Tour of **Farnham**



Walk Leaders: Roger Jude and

Gary Meyjes

Start Time: 10am

Approx. Finish Time: 11:30am

Distance: 1 - 1.5 miles

Meeting Point: Wagon Yard

Car Park, Lower Church Ln, Farnham, GU9 7PS

///untrained.sideburns.binder

Join a local guide to discover more about the history of our lovely 'Georgian' town. The walks are led by enthusiastic and experienced local guides who will relate the history and architecture of the attractive small town ranging from the Stone Age, through to the Anglo Saxon, Norman and Georgian periods, via the time when Farnham was the centre of hop production and brewing, returning to the present day! The cost is £5 per head - proceeds are donated to local charities.

Ward Walks

We are delighted to introduce Ward Walks to this year's Farnham Walking Festival programme.

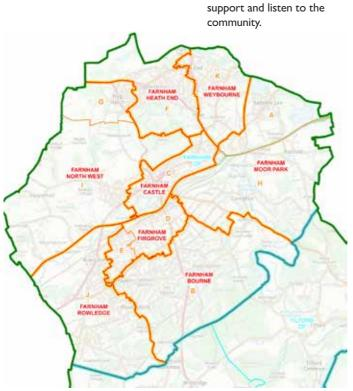
Farnham Town Council has 16 elected councillors who represent 8 wards. Two councillors are elected for each ward. Town Councillors are unpaid and represent a population of around 40.000.

This is the perfect opportunity for you to come along and chat to your elected representatives in an informal setting.

Role of a town councillor: A town councillor is elected by the voters in the ward in which they have chosen to stand.

Town councillors have three main areas of work, which include:

- Decision-making such as deciding what activities to support and how the money should be spent.
- Monitoring and lobbying including representing community views on all services within the town.
- Getting involved locally by attending events to support and listen to the community.





Ward Walk -Weybourne

6pm Rowhills Field Centre Car Park



Ward Walk - Hale and Heath End

6pm Hale Village Hall Car Park

Ward Walk -Wrecclesham and Rowledge

6pm St James' Church, Rowledge

Ward Walk - Bourne

6pm Spotted Cow Public House



Ward Walk -**Badshot Lea and** Moor Park

6pm, 3.4 miles Shephard & Flock Public House



Ward Walk - North West Farnham 2:30pm

Entrance to UCA



Ward Walk - Castle

10:30am Gostrey Meadow Bandstand



Ward Walk -Shortheath and **Firgrove**

10:30am Loaf Bakery, 41 Ridgeway Road, GU9 8NN

Thank you to all the wonderful organisations leading our walks and to our generous sponsors:



Kidd Rapinet Solicitors in Farnham are once again generously sponsoring our busy schedule of summer events, including this year's Walking Festival.

Kidd Rapinet have been established for over 20 years, offering a range of family and commercial law services.

Thank you to all the walk leaders and organisations for taking part in this year's festival:

Bake Natter and Roll Farnham WI
Farnham & District Ramblers
Farnham in Bloom
Farnham Town Council
Farnham Town Councillors
Forestry England
Helen Arkell Dyslexia Charity
Rushmoor Borough Council
Surrey Hills Society
Tice's Meadow Bird Group
Waverley Borough Council
WWF-UK

Thank you to Farnham Town Council, Imogen, and Hedgehogs for providing the photographs for this brochure.



The Farnham Walking Festival guide is published by Farnham Town Council.

Address:

Farnham Town Council, Towr Hall, South Street, Farnham, Surrey, GU9 7RN

Г**еl:**)1252 71266

Web:

www.farnham.gov.uk

Email:

customer.services@farnham.gov.uk

Instagram & Facebook: @farnhamofficial







26 MAY - MISSY NELSON BAND
02 JUN - VIC CRACKNELL SWING BAND
09 JUN - FARNHAM BIG BAND
16 JUN - THE REPLAYS

23 JUN - FARNHAM FOLK DAY (1-5PM)

30 JUN - PROMS AND POP IN THE PARK (12-6PM)

07 JUL - KINDRED SPIRIT
14 JUL - REVIVALS

21 JUL - FABULOUS FUNKY FUNKS

28 JUL - YOUNG ARTISTS SHOWCASE (2-5PM)

04 AUG - HOLLIE HUNT

11 AUG - WORLD MUSIC DAY (1-5PM)

18 AUG - SQUEEZEBOX
25 AUG - FABULOUS DUCK BROTHERS
01 SEP - BOOMERS

GOSTREY MEADOW FARNHAM

WWW.FARNHAM.GOV.UK

Organised by:



Principal sponsor:

kiddrapinet