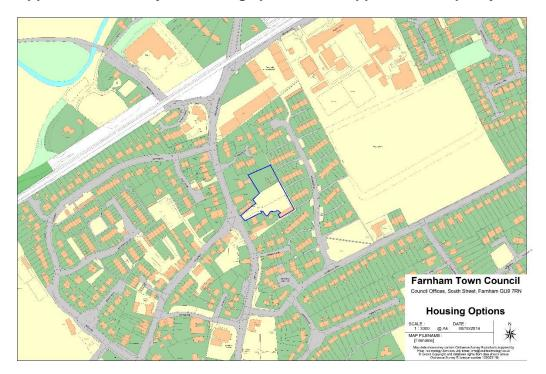
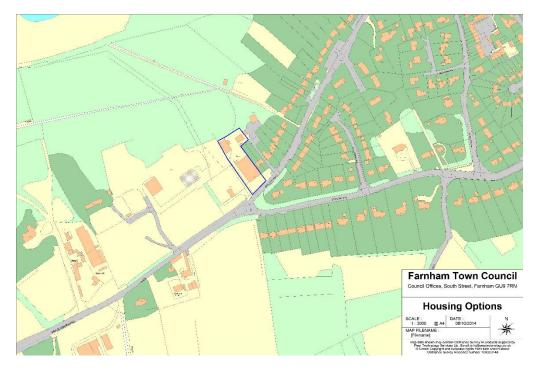
Appendix 1

Housing Option Site Maps

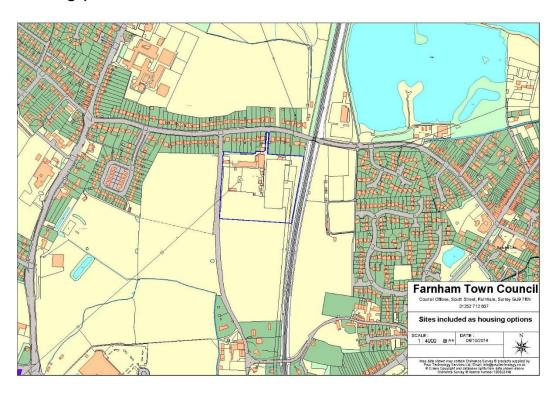
Land rear of Viners Mead and Colemans, Wrecclesham Road (Site Area: 0.42ha; Approximate Density 35 dwellings per hectare; approximate capacity 15 dwellings)



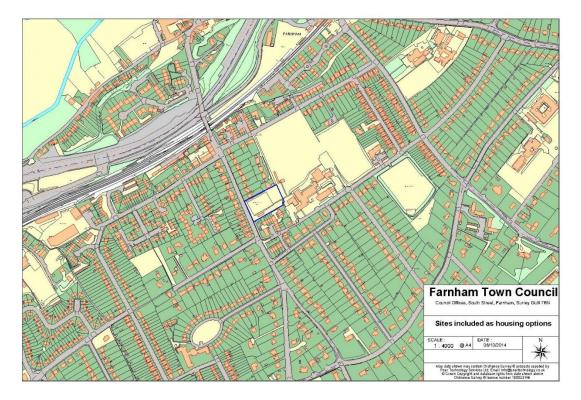
b) Stephenson's Engineering site, 66 Wrecclesham Hill (Site Area: 0.32ha; Approximate Density 25 dwellings per hectare; approximate capacity 10 dwellings)



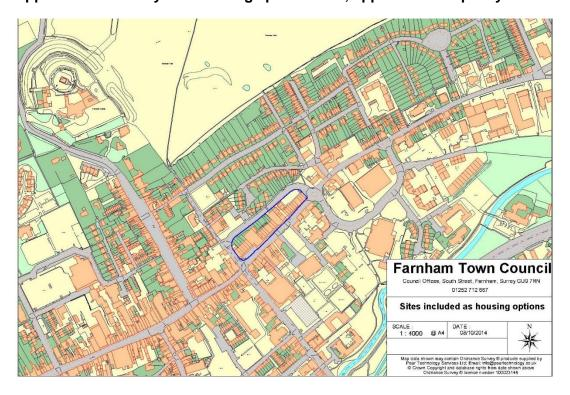
c) Part of SSE Farnham Depot, Lower Weybourne Lane and adjoining land (Site Area: 3.3ha; Approximate Density 30 dwellings per hectare; approximate capacity 90 dwellings)



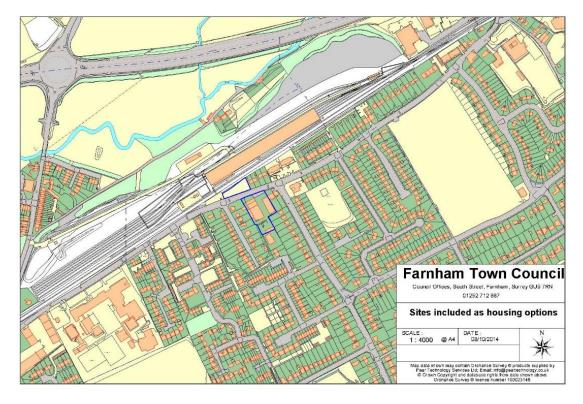
d) Part of Farnham College (Tennis Courts), east of Firgrove Hill (Site Area: 0.45ha; Approximate Density 30 dwellings per hectare; approximate capacity 15 dwellings)



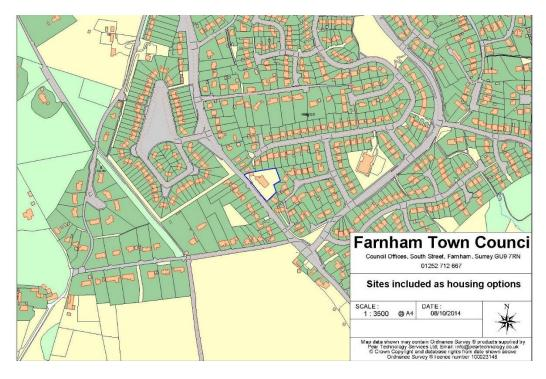
e) The Woolmead, (East Street) – see Policy FNP17 – The Woolmead (Site Area: 0.8ha; Approximate Density 125 dwellings per hectare; approximate capacity 100 dwellings)



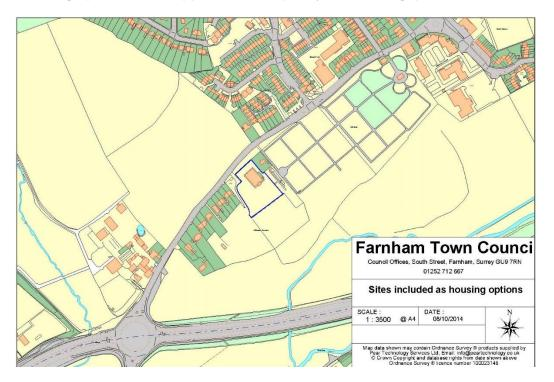
f) The Dairy, Weydon Lane (Site Area: 0.44ha; Approximate Density 30 dwellings per hectare; approximate capacity 15 dwellings)



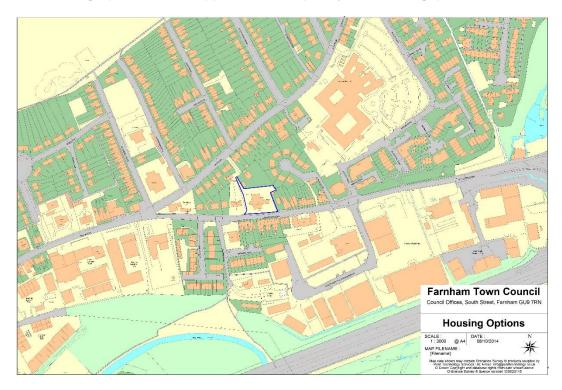
g) Wellingtons, Folly Hill (Site Area: 0.22ha; Approximate Density 30 dwellings per hectare; approximate capacity 5 dwellings)



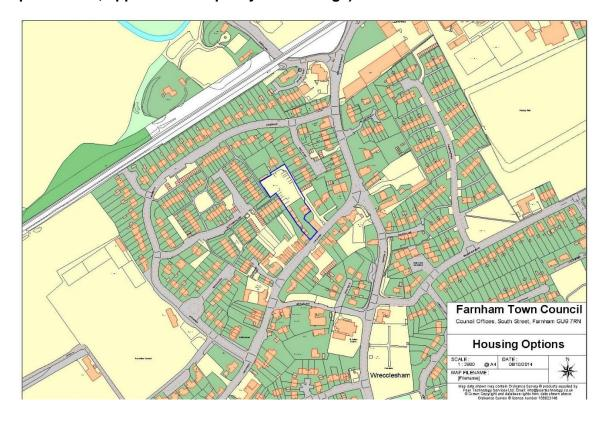
h) Brethren's Meeting Room, West Street (Site Area: 0.46ha; Approximate Density 20 dwellings per hectare; approximate capacity 10 dwellings)



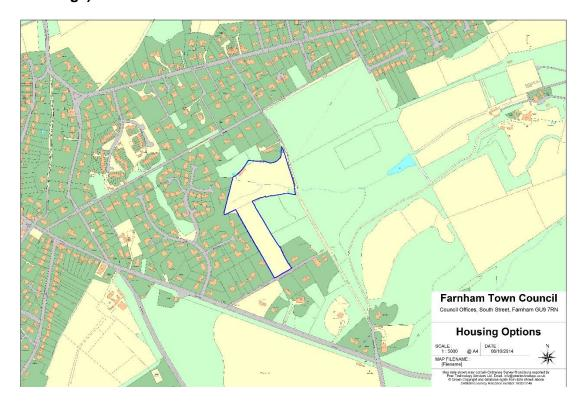
i)Land between Hale Road and Guildford Road (Site Area: 0.2ha; Approximate Density 50 dwellings per hectare; approximate capacity 10 dwellings)



j) Coal Yard, Wrecclesham Hill (Site Area: 0.48ha; Approximate Density 50 dwellings per hectare; approximate capacity 25 dwellings)



k) West of Switchback Lane, Rowledge (Site Area: 2.3ha (reduced for on-site landscape retention) Density 10 dwellings per hectare; approximate capacity 10 dwellings)



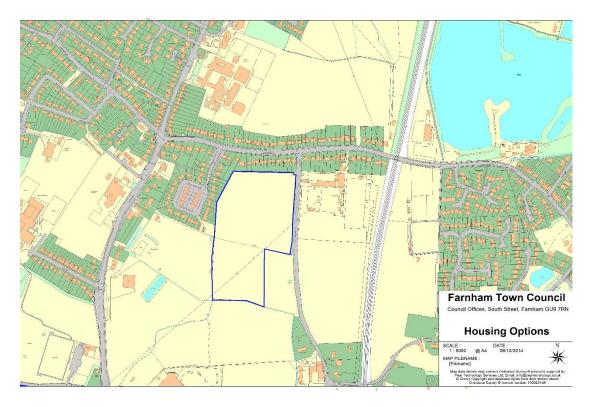
I) Land to the south of Monkton Lane (Site Area: 3.06ha; Approximate Density 20 dwellings per hectare; approximate capacity 60 dwellings)



m) Land at South East Badshot Lea off Georges Road (Site Area: 2.9ha; Approximate Density 30 dwellings per hectare; approximate capacity 80 dwellings)



n) Land west of Green Lane, Badshot Lea (Site Area: 7.9ha (reduced for on-site SANG and as only northern part of the site suitable for development); Approximate Density 30 dwellings per hectare; approximate capacity 80 dwellings)



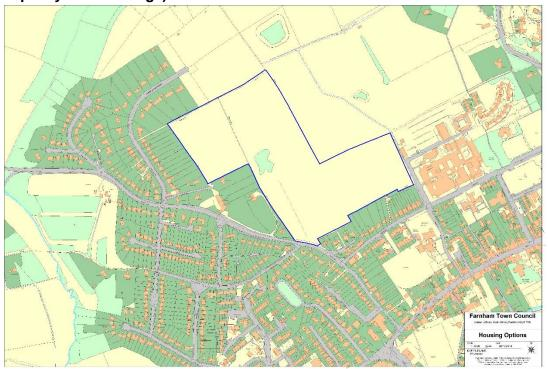
o) Land at Little Acres Nursery and south of Badshot Lea (Site Area: 4.45ha; Approximate Density 30 dwellings per hectare; approximate capacity 130 dwellings) SANG to be provided immediately to the south of the site on land within the control of the promoter of this site.



p) Coxbridge Farm, off Alton Road (Site Area: 14.2 ha (reduced for on-site landscaping, open space and SANG); Approximate Density 20 dwellings per hectare; approximate capacity 200 dwellings)



q) Land off Crondall Lane and rear of Three Styles Road (Site Area:11.24ha (reduced for on-site SANG); Approximate Density 20 dwellings per hectare; approximate capacity 160 dwellings)



r) Garden Style, Wrecclesham Hill (Site Area: 4.9ha (reduced for on-site landscape retention and provision of SANG); Approximate Density 25 dwellings per hectare; approximate capacity 70 dwellings)

